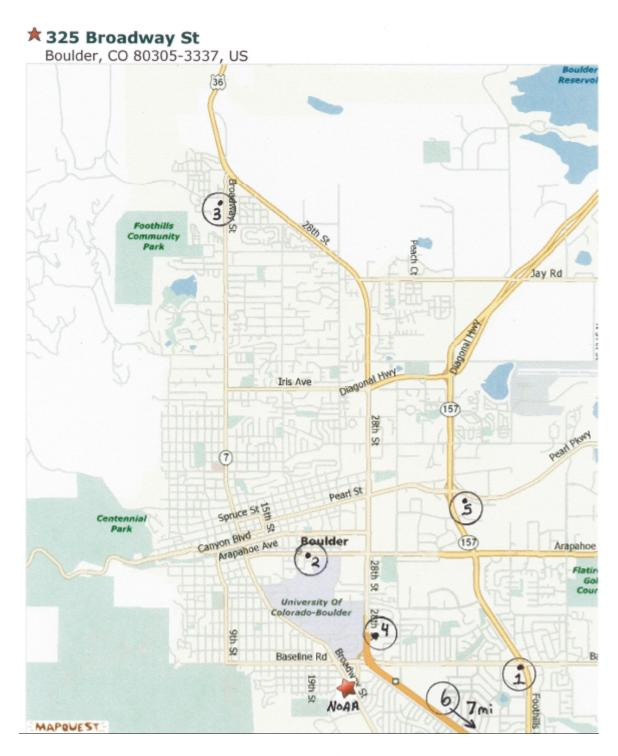
Hotels in the Boulder Area for WMO SG-RFC Meeting Meeting Dates: January 16-18



Hotel Locations

1) Homewood Suites by Hilton

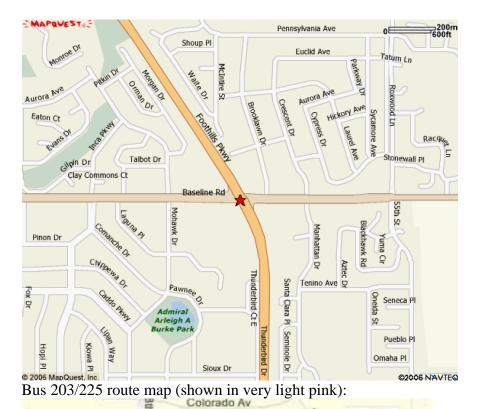
4950 Baseline Road

Boulder, Colorado 80303

Phone: +1-303-499-9922

Room Rate: 129 to 169 USD (room includes kitchen)

<u>Note:</u> The NOAA facility may be reached by bus route 203 or 225. Board near the hotel (see page 12) and disembark near intersection of Baseline Road and Broadway Street (see Page 13). The security office to the NOAA facility is located approximately 250 meters south of the intersection on Broadway Street.

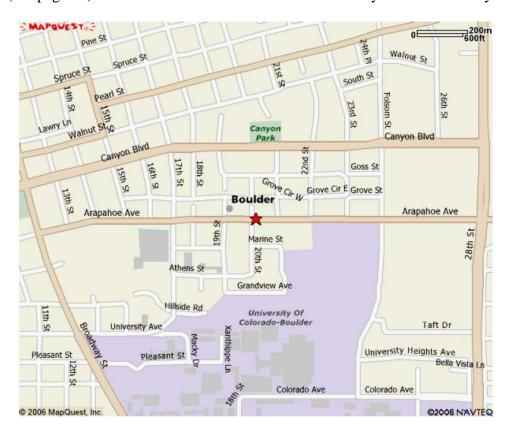




2) Quality Inn & Suites 2020 Arapahoe Avenue Boulder, Colorado 80302

Phone: +1-303-449-7550 Fax: +1-303-449-1082 Room Rate: 99 to 159 USD

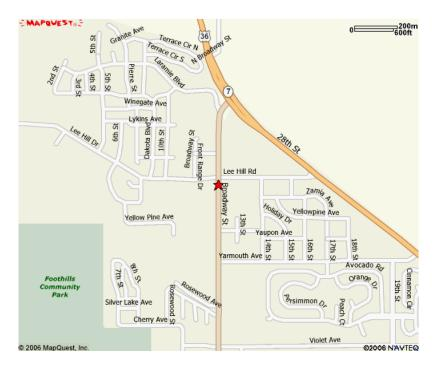
<u>Note:</u> The NOAA facility may be reached by walking to Broadway Street and boarding the SKIP bus route (see page 10). Disembark the bus near the NOAA facility at 325 Broadway Street (see page 9).



3) Holiday Inn Express 4777 North Broadway Boulder, Colorado 80304 Phone: +1-303-442-6600

Room Rate: 89 to 139 USD

<u>Note:</u> The NOAA facility may be reached by boarding the SKIP bus route (see page 11). Disembark the bus near the NOAA facility at 325 Broadway Street (see page 9).



Bus SKIP Route Map (shown in green):



4) Best Western 770 28th Street Boulder, CO 80303

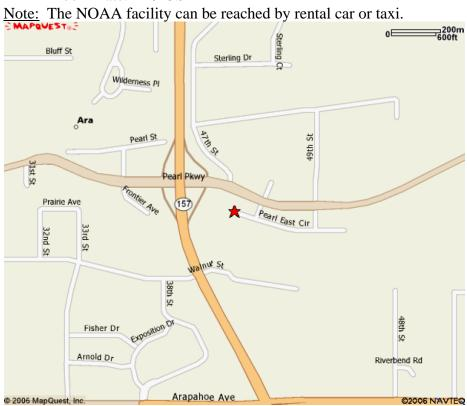
> Phone: +1-303-449-3800 Room Rate: 69 to 75 USD

Note: The NOAA facility may be reached by ½ kilometer walk, rental car or taxi.



5) Courtyard by Marriott 4710 Pearl East Circle Boulder, CO 80301

Phone: +1-303-440-4700 Room Rate: 149 USD



6) Hampton Inn Boulder/Louisville

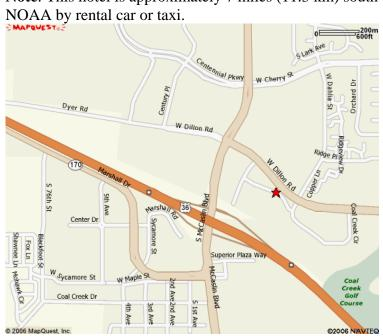
912 West Dillon Road

Louisville, Colorado 80027

Phone: +1-303-666-7700

Room Rate: 109 to 129 USD (continental breakfast included)

Note: This hotel is approximately 7 miles (11.3 km) south of the NOAA facility, but has easy access to NOAA by reptal car or taxi



Driving directions for Hampton Inn (912 West Dillon Road):

Directions		Distance
Total Est. Tin	ne: 10 minutes Total Est. Distance: 6.82 miles	
START	1:Start out going NORTHWEST on W DILLON RD.	0.1 miles
()	2:Turn RIGHT to stay on W DILLON RD.	0.1 miles
•	3:Turn LEFT onto S MCCASLIN BLVD.	0.1 miles
WEST 36	4:Merge onto US-36 W toward BOULDER.	5.4 miles
EXIT	5:Take the BASELINE RD exit toward CO-93.	0.2 miles
•	6:Turn LEFT onto BASELINE RD.	0.3 miles
93	7:Turn LEFT onto BROADWAY ST / CO-93 S.	0.2 miles
END	8:End at 325 Broadway St Boulder, CO 80305-3337, US	
Total Est. Tin	ne: 10 minutesTotal Est. Distance: 6.82 miles	

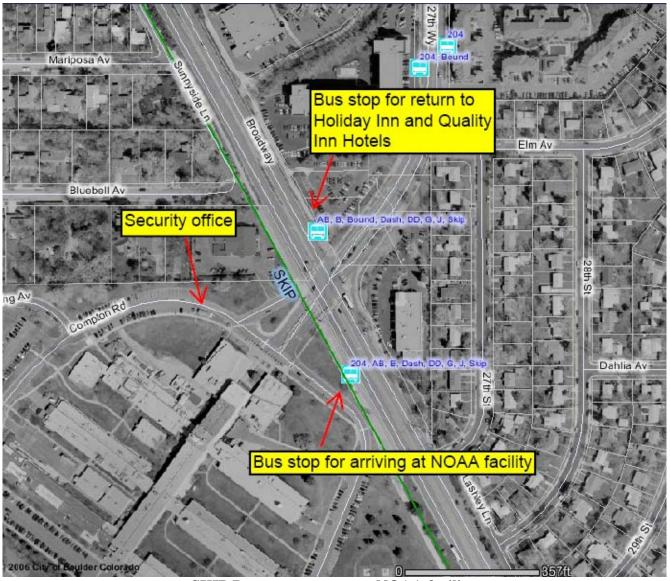


Start: 912 W Dillon Rd Louisville, CO 80027-9448, US

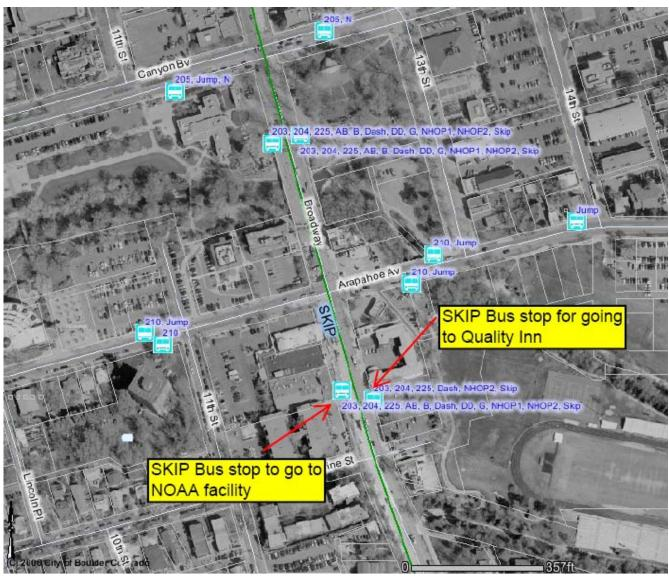


End: 325 Broadway St Boulder, CO 80305-3337, US

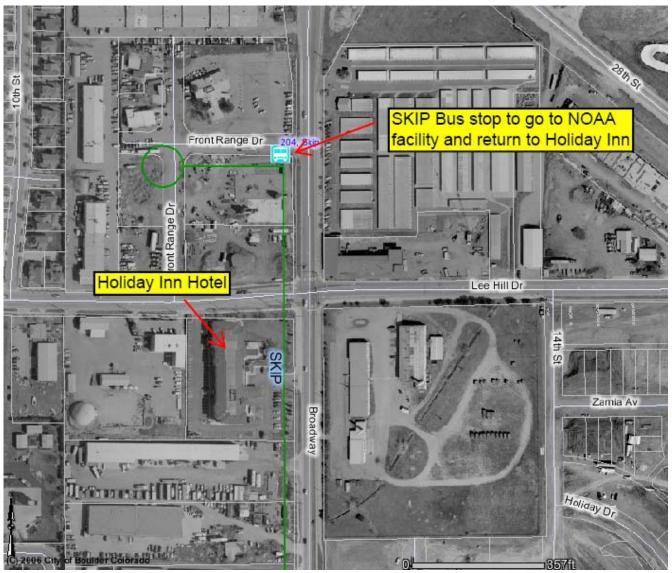




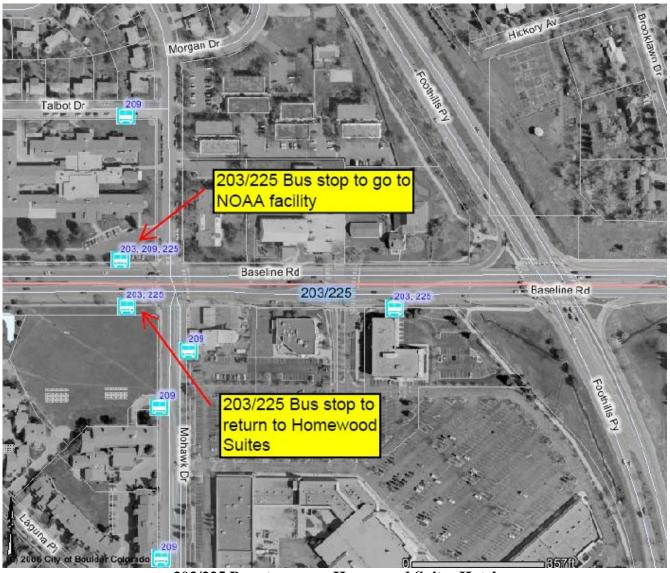
SKIP Bus route stops near NOAA facility.



SKIP Bus stops near Quality Inn and Suites Hotel



SKIP Bus stop near Holiday Inn Express Hotel



203/225 Bus stops near Homewood Suites Hotel

